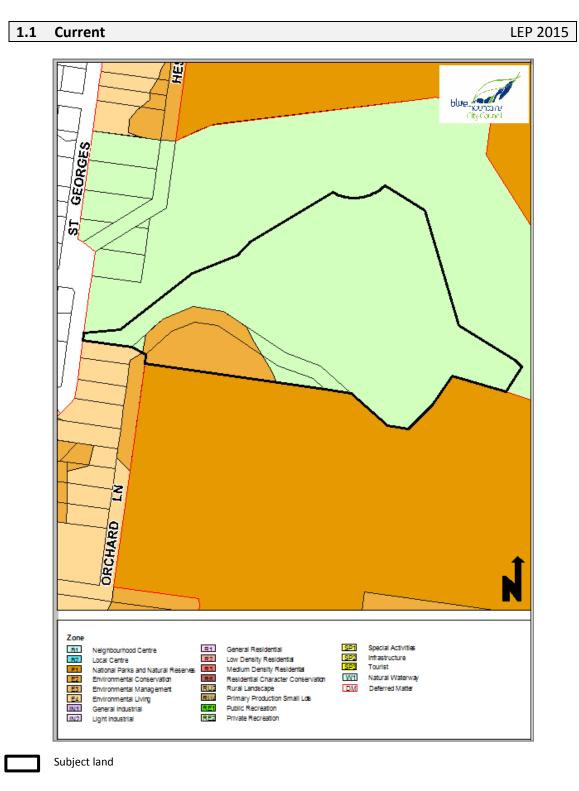
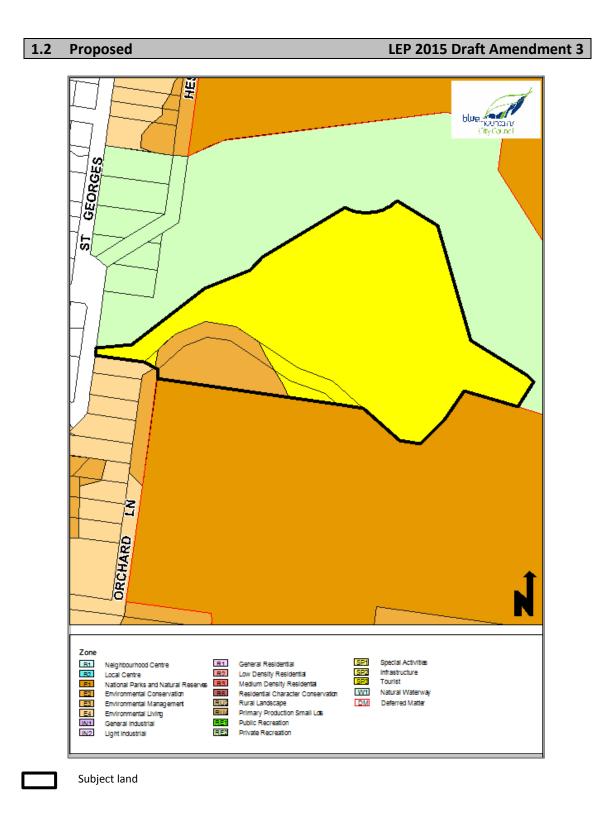
1 Sublime Point Road, Leura

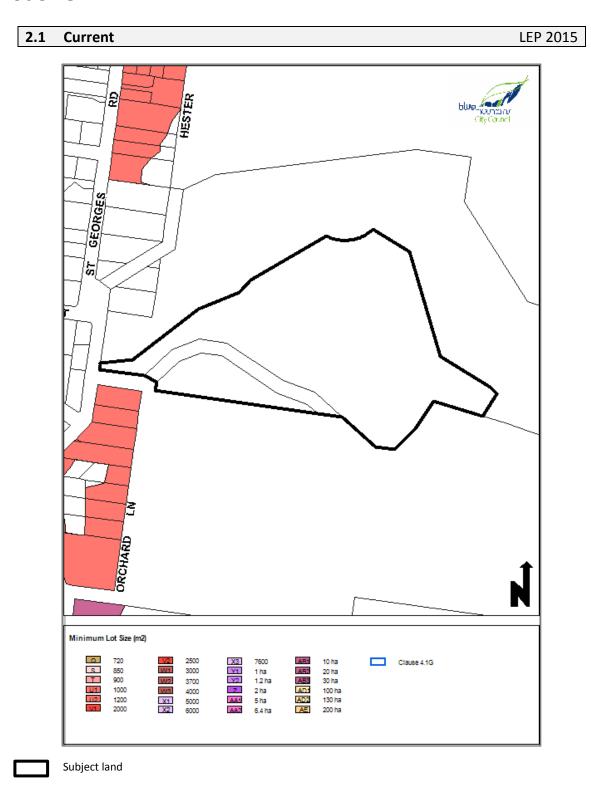
### 1 Land Zoning

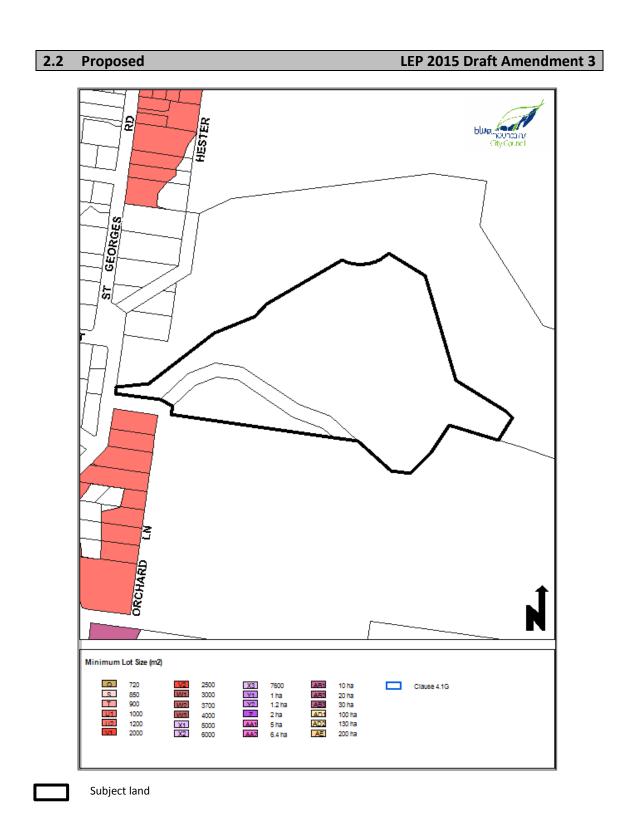




1 Sublime Point Road, Leura

### 2 Lot Size

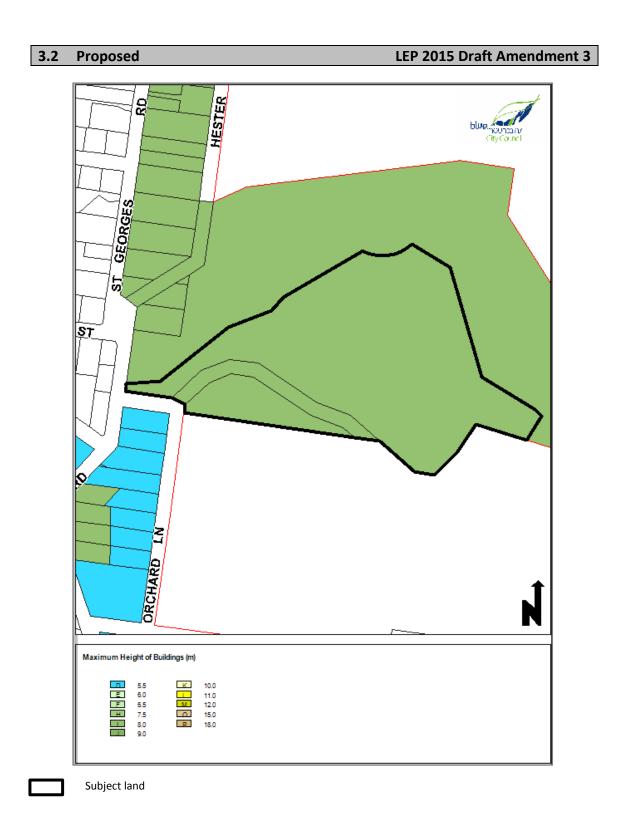




1 Sublime Point Road, Leura

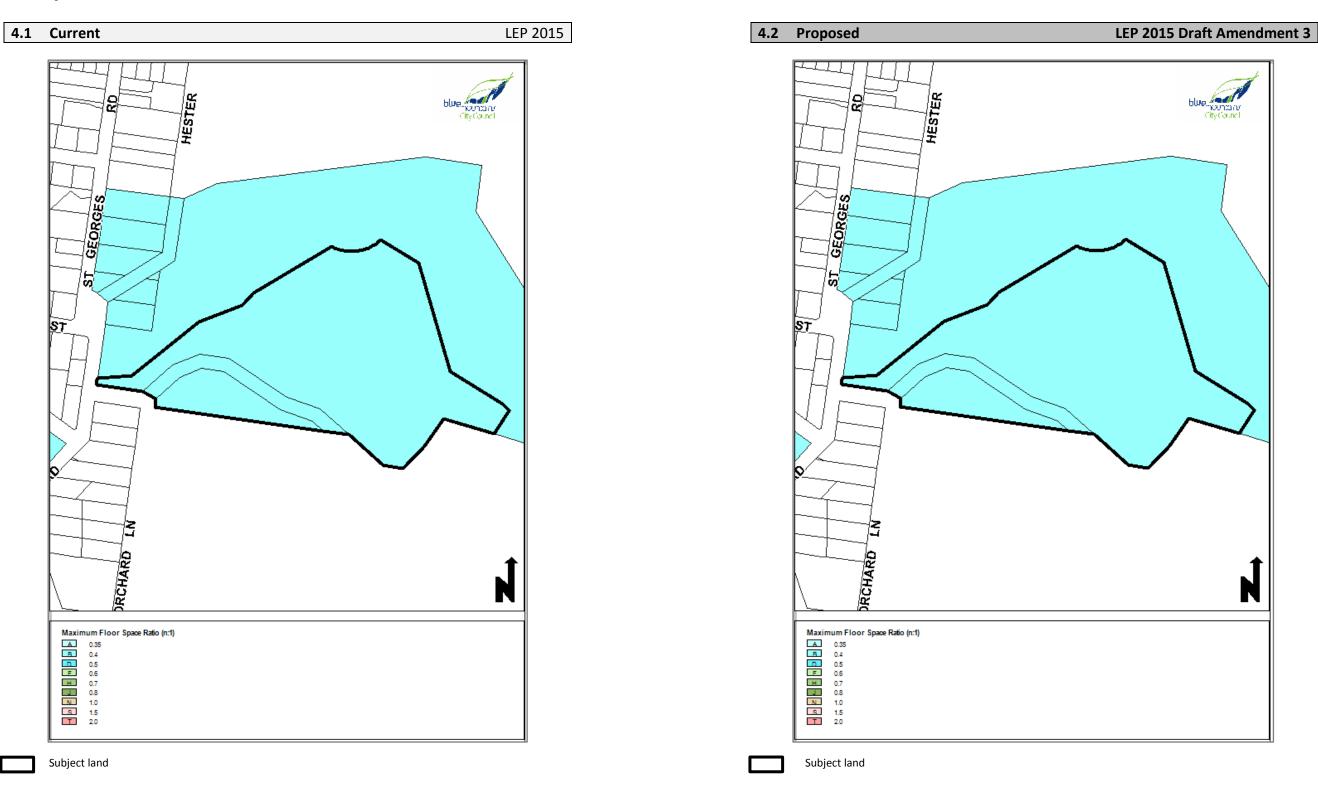
## 3 Height of Buildings



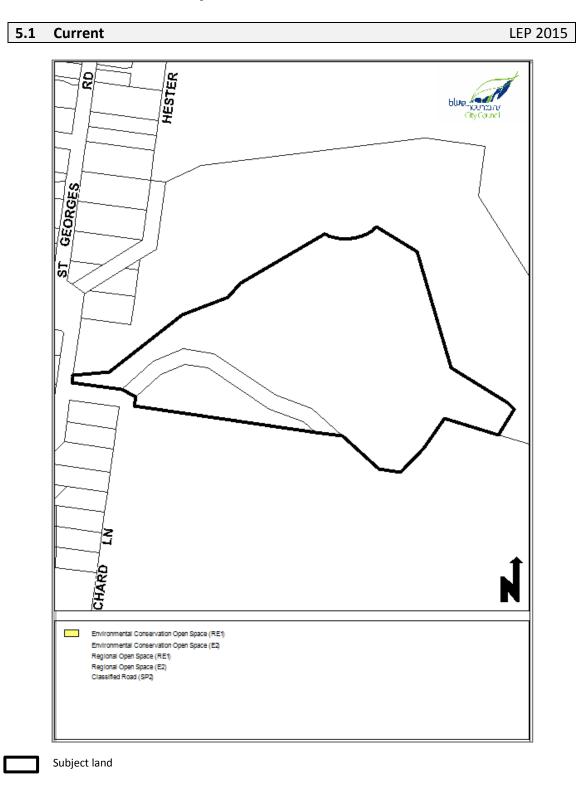


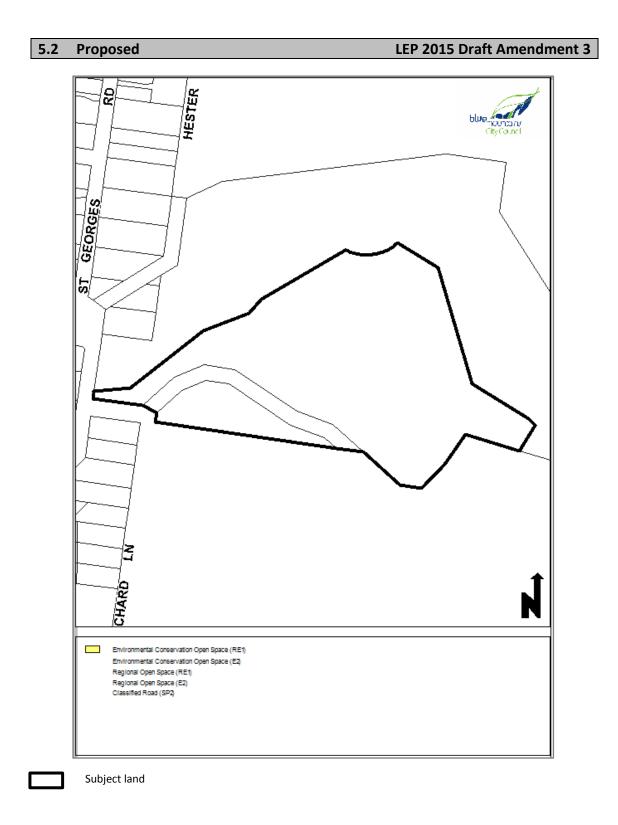
1 Sublime Point Road, Leura

# 4 Floor Space Ratio

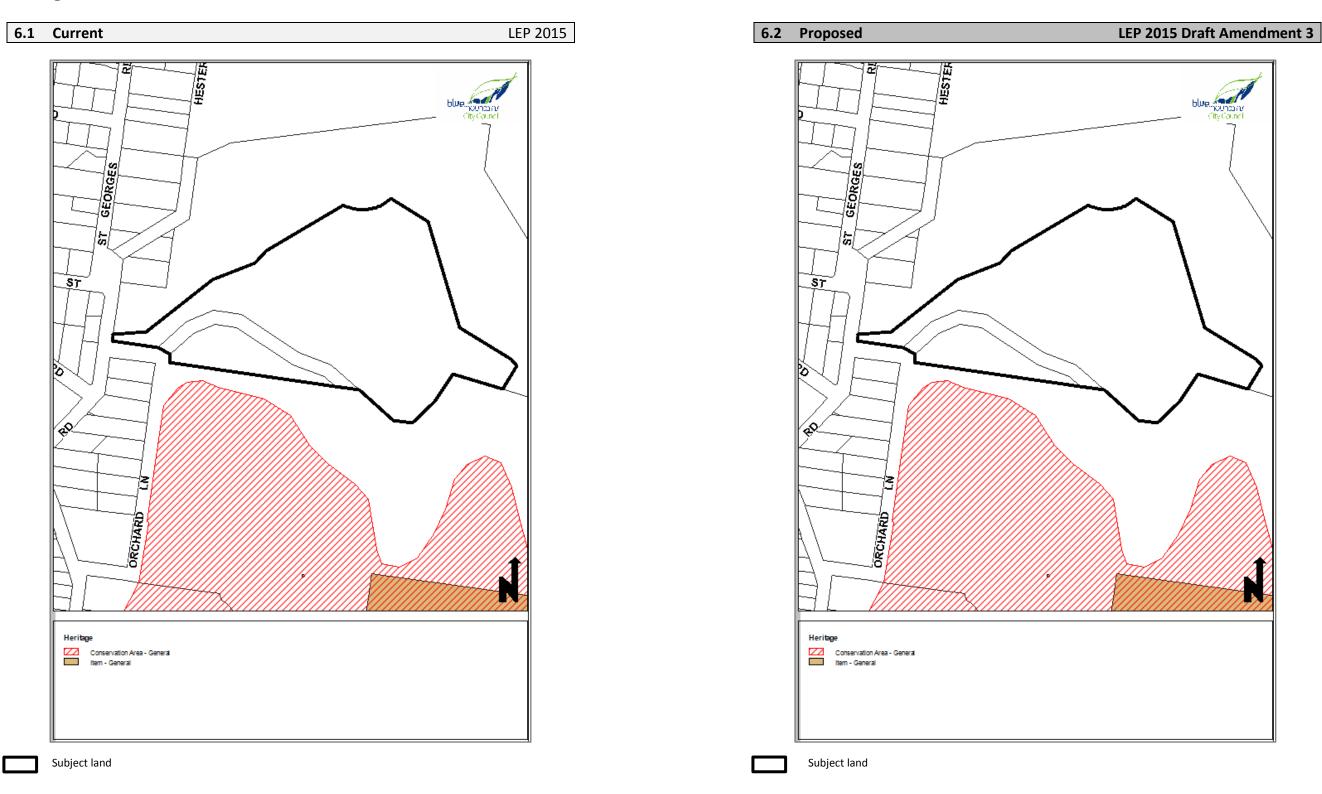


## 5 Land Reservation Acquisition



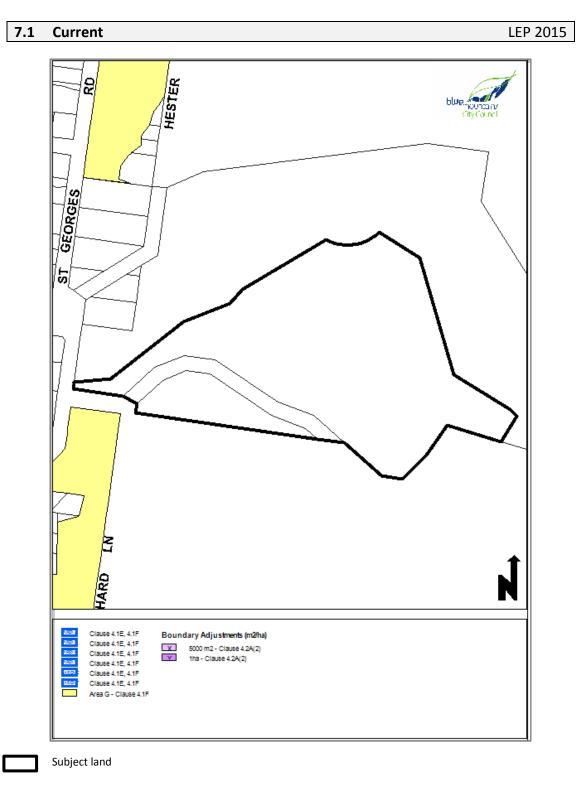


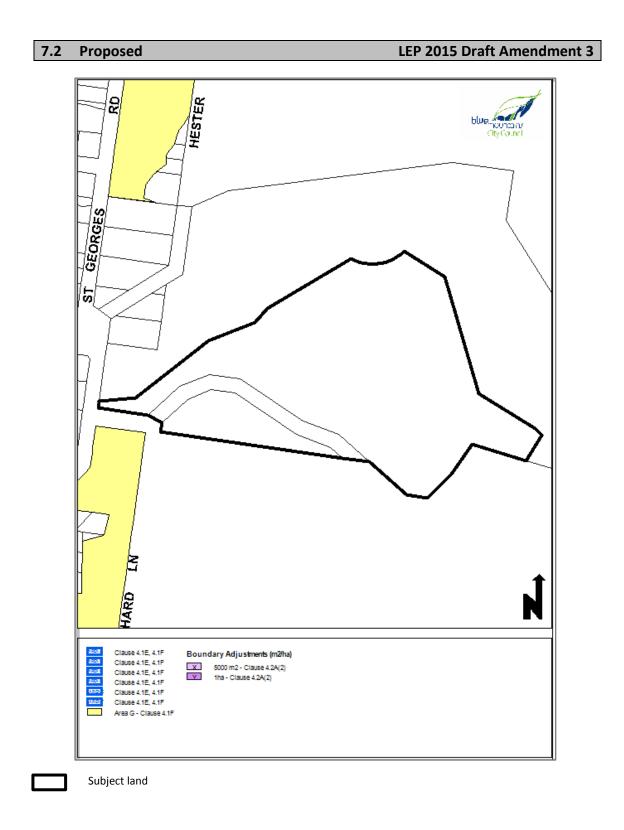
## 6 Heritage



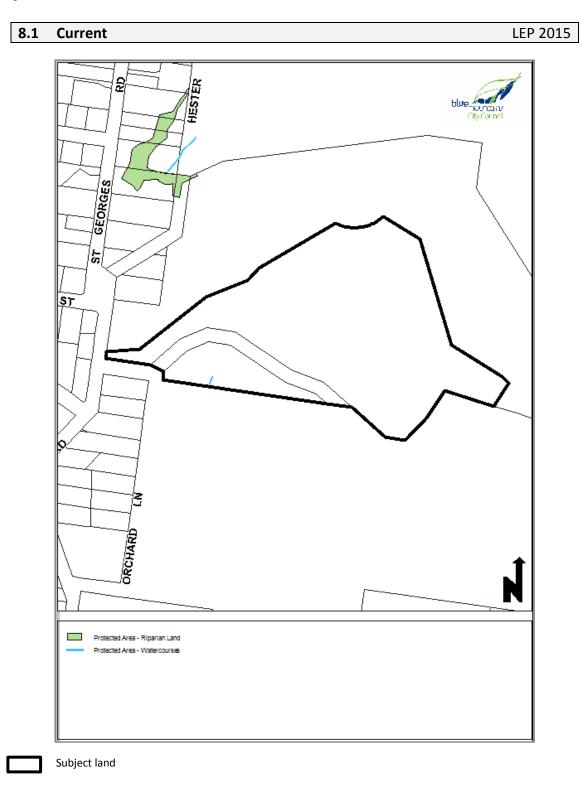
1 Sublime Point Road, Leura

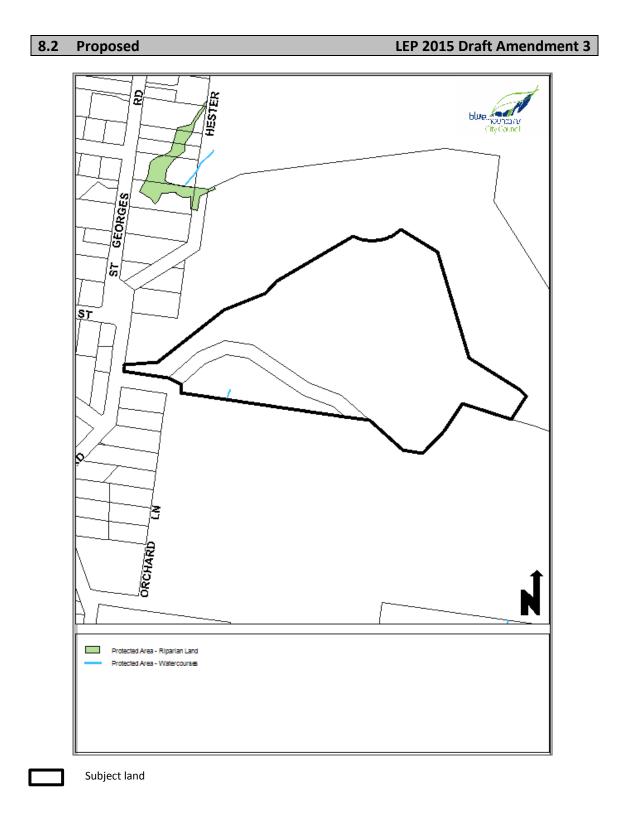
### 7 Lot Averaging



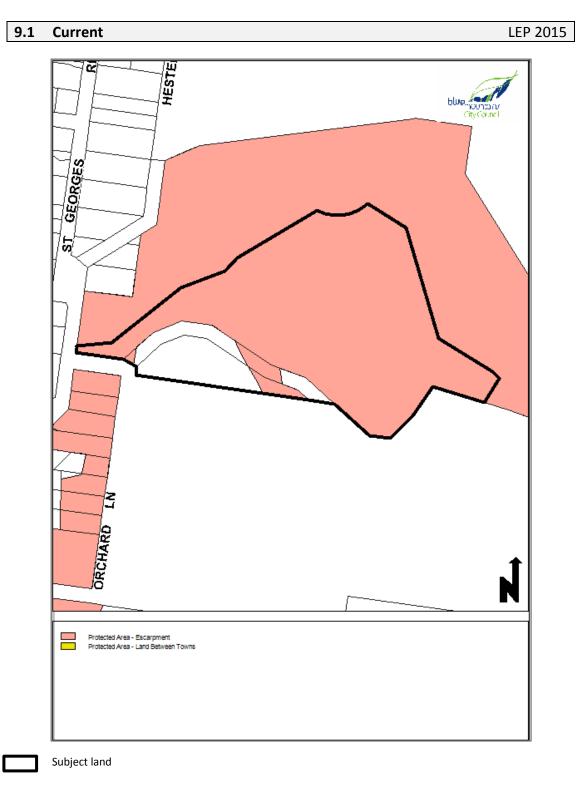


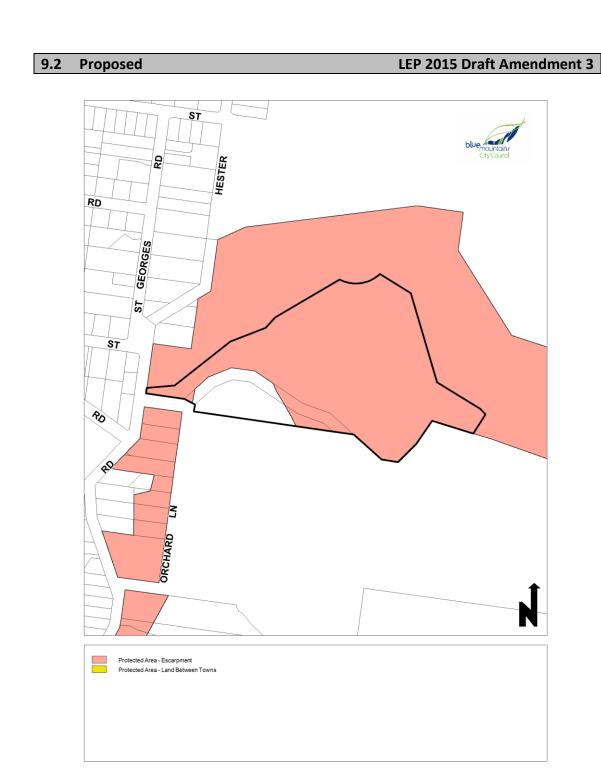
## 8 Riparian Lands and Watercourses





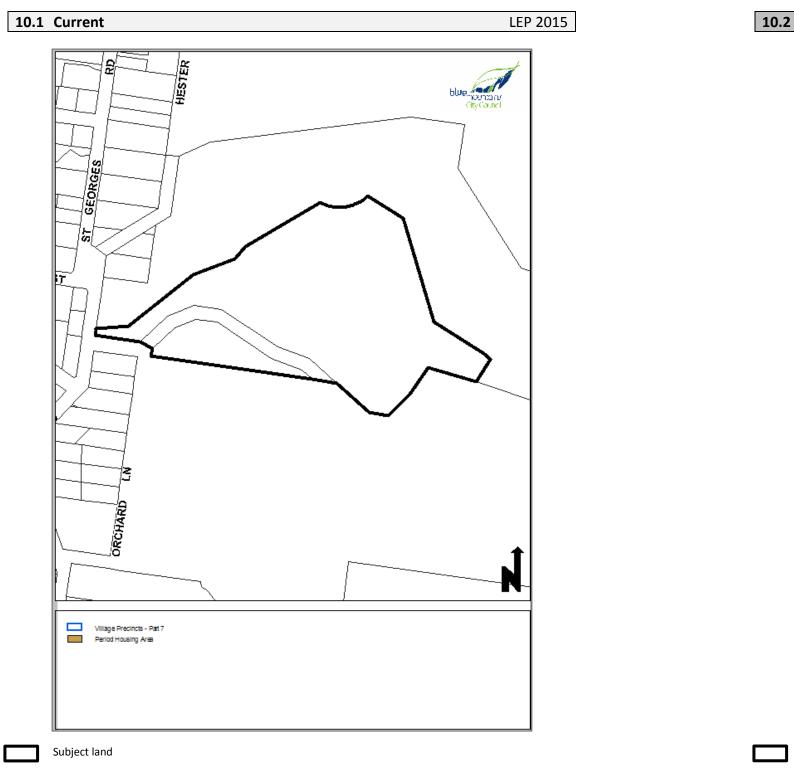
## 9 Scenic and Landscape Values

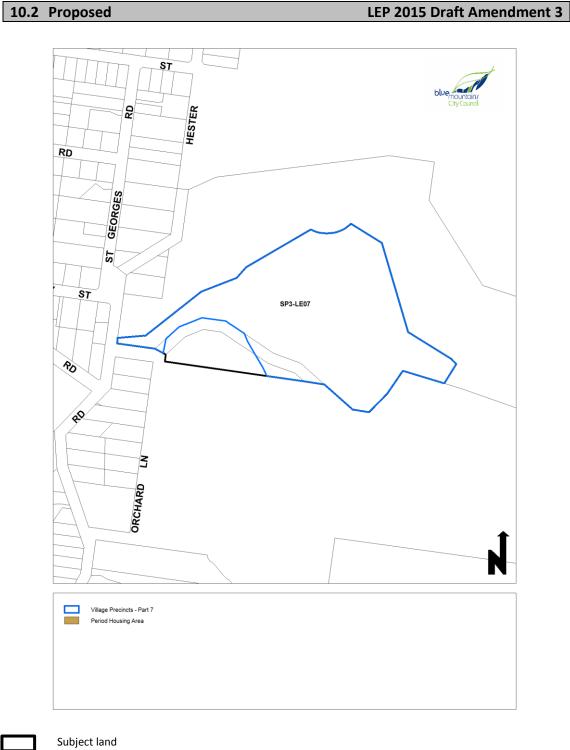




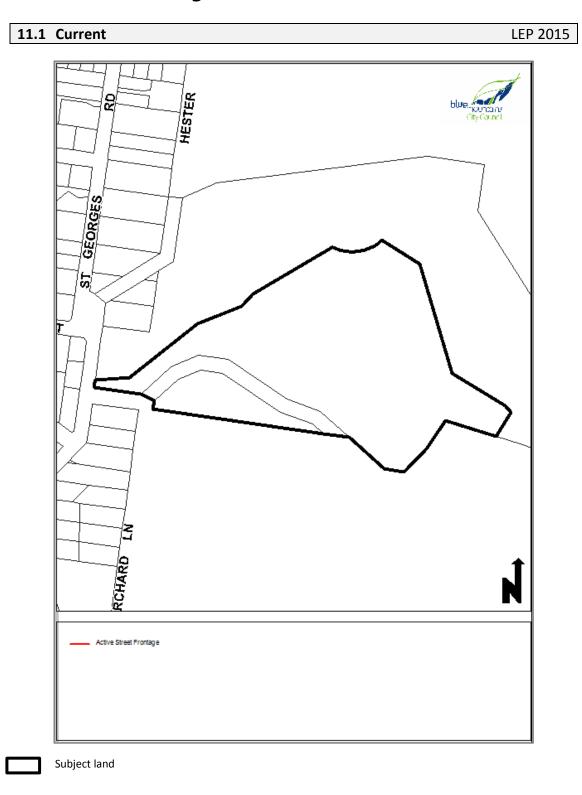
Subject land

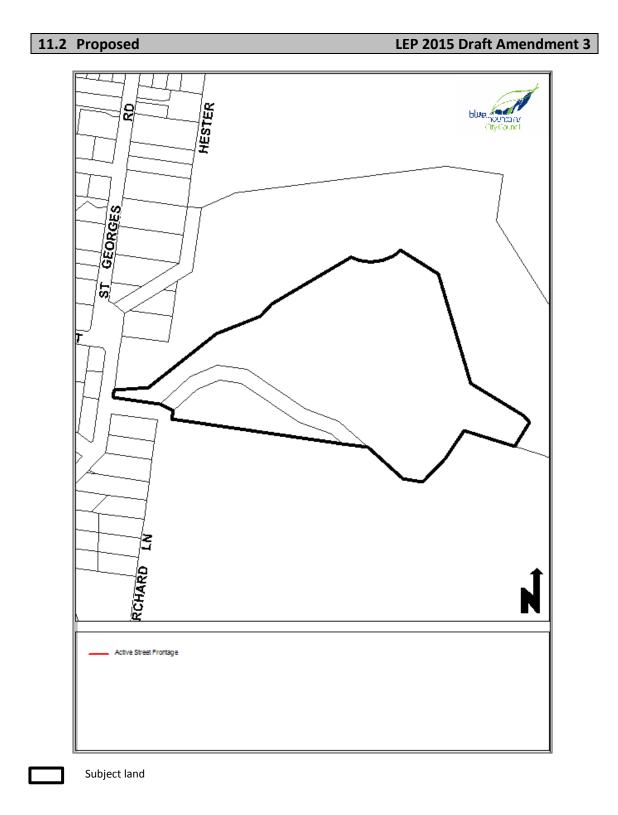
### 10 Built Character



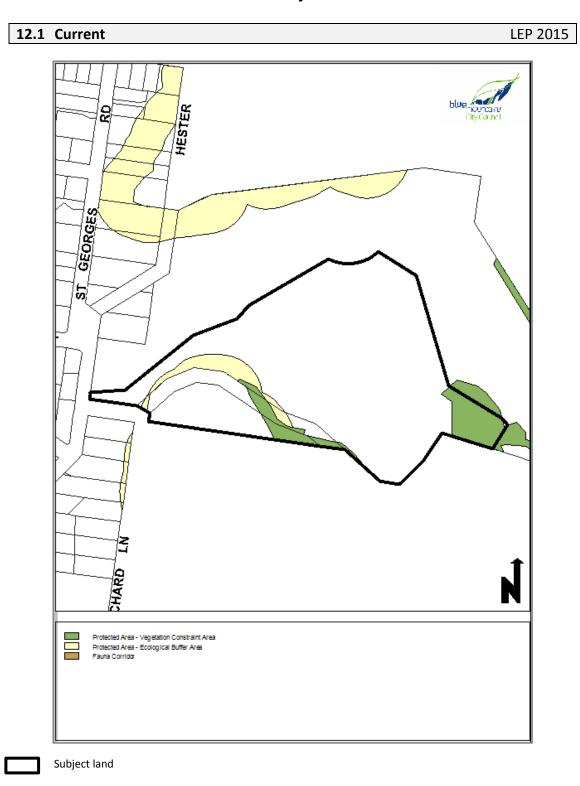


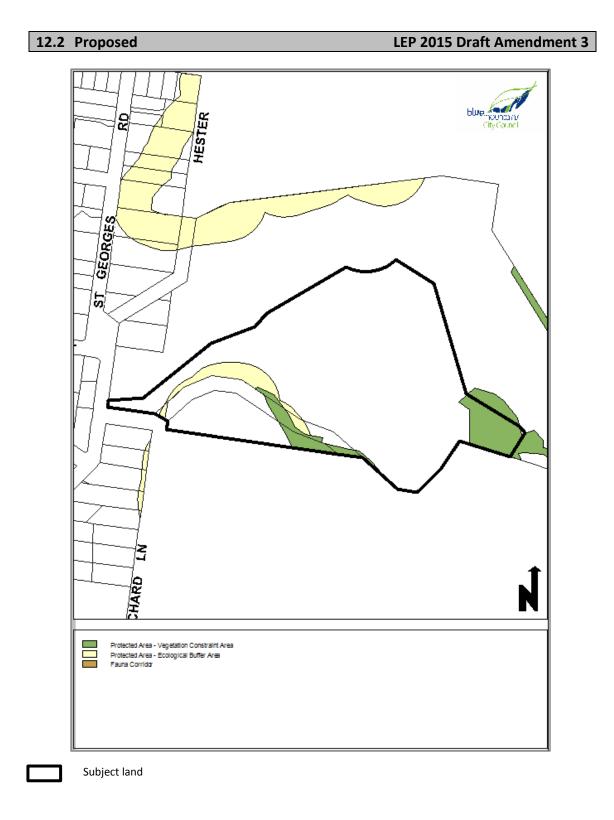
### 11 Active Street Frontages



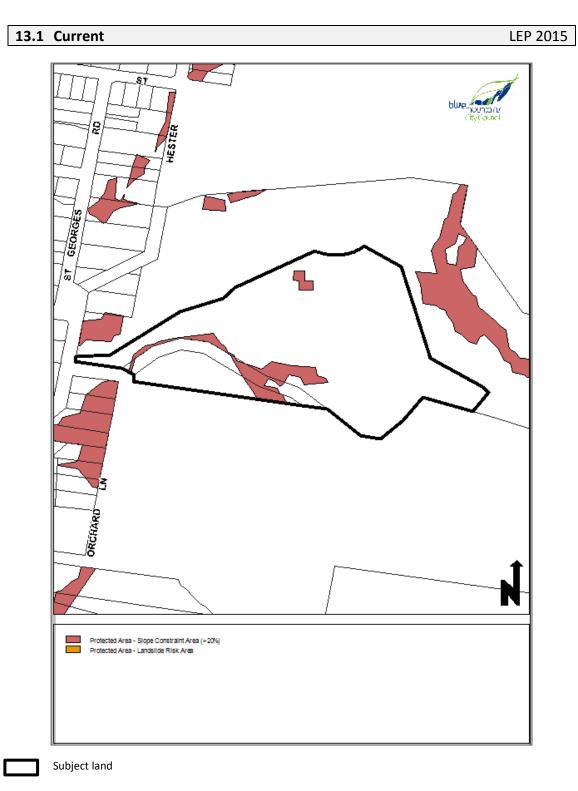


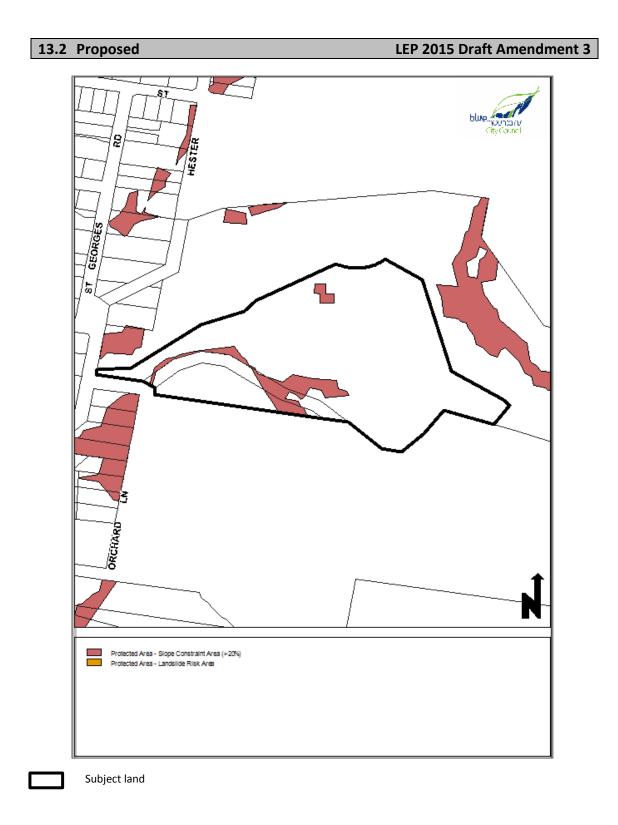
## 12 Natural Resources - Biodiversity






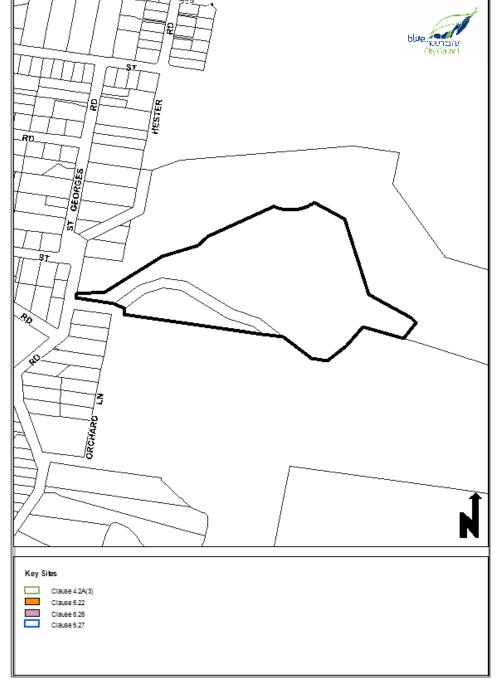
### 13 Natural Resources - Land



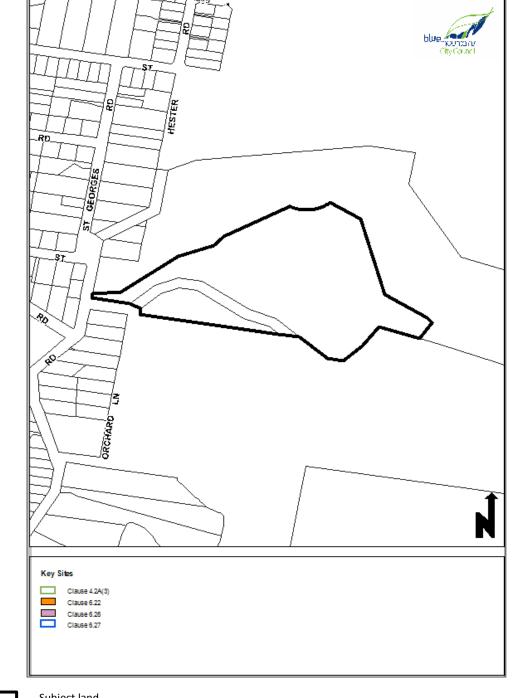


# 14 Key Sites









Subject land